

## India Meteorological Department (Ministry of Earth Sciences)

HOURLY UPDATE ON CYCLONIC STORM 'ASANI'

## **BULLETIN NO. 08**

DATE: 11-05-2022

TIME OF ISSUE: 1930 HRS IST

DATE/TIME (IST) OF	BASED ON 11-05-2022 (1730 HRS IST)
OBSERVATION	
LOCATION LATITUDE/LONGITUDE	THE <b>CYCLONIC STORM 'ASANI' (PRONOUNCED AS 'ASANI')</b> WEAKENED INTO A DEEP DEPRESSION AND LAY CENTRED AT <b>1730 HRS IST</b> OF TODAY, THE 11 <sup>th</sup> MAY, 2022 OVER WESTCENTRAL BAY OF BENGAL, NEAR LATITUDE 16.3°N AND LONGITUDE 81.3°E, CLOSE TO ANDHRA PRADESH COAST, ABOUT 20 KM NORTHEAST OF MACHILIPATNAM, 50 KM WEST- SOUTHWEST OF NARSAPUR. LATEST OBSERVATIONS INDICATE THAT THE SYSTEM IS CROSSING ANDHRA PRADESH COAST BETWEEN MACHILIPATNAM AND NARSAPUR AS A DEEP DEPRESSION WITH WIND SPEED OF 55-65 GUSTING TO
CURRENT INTENSITY NEAR CENTRE	75 KMPH. 55-65 KMPH GUSTING TO 75 KMPH
PAST MOVEMENT	MOVED NEARLY NORTHWARDS WITH A SPEED OF ABOUT 7KMPH DURING PAST 06 HOURS.
FORECAST MOVEMENT	IT WOULD MOVE NORTH-NORTHEASTWARDS ALONG YANAM, KAKINADA & TUNI COASTS AND EMERGE INTO WESTCENTRAL BAY OF BENGAL OFF NORTH ANDHRA PRADESH COAST AS A WEAKER SYSTEM AROUND TOMORROW NIGHT.
FORECAST INTENSITY	<ul> <li>LIKELY TO WEAKEN FURTHER INTO A DEPRESSION BY 12TH MAY MORNING.</li> <li>SQUALLY WIND SPEED REACHING 55-65 KMPH GUSTING TO 75 KMPH IS PREVAILING AROUND THE SYSTEM CENTER AND ADJOINING WESTCENTRAL BAY OF BENGAL. IT WOULD GRADUALLY DECREASE BECOMING 45-55 KMPH GUSTING TO 65 KMPH OVER WESTCENTRAL BAY OF BENGAL AND ALONG AND OFF ANDHRA PRADESH COAST BY 12<sup>TH</sup> MAY MORNING.</li> </ul>
FORECAST WIND ALONG THE COAST	<ul> <li>SQUALLY WIND SPEED REACHING 55-65 KMPH GUSTING TO 75 KMPH LIKELY TO PREVAIL ALONG &amp; OFF KRISHNA, EAST &amp; WEST GODAVARI, YANAM OF PUDUCHERRY UT AND VISAKHAPATNAM DISTRICTS IT WOULD THEN DECREASE GRADUALLY TO 45-55 KMPH GUSTING TO 65 KMPH OVER THE SAME REGION BY 12<sup>TH</sup> MAY MORNING. 40-50 KMPH GUSTING TO 60 KMPH LIKELY TO PREVAIL ALONG &amp; OFF ADJOINING DISTRICTS OF COASTAL ANDHRA PRADESH DURING THE SAME PERIOD.</li> </ul>


	<ul> <li>SQUALLY WIND SPEED REACHING 40-50 KMPH GUSTING 60 KMPH IS LIKELY TO CONTINUE ALONG &amp; OFF ODIS COAST ON 11<sup>TH</sup> TO 12<sup>TH</sup> MAY</li> </ul>	
FORECAST RAINFALL	11 <sup>th</sup> MAY: LIGHT TO MODERATE RAINFALL AT M PLACES WITH HEAVY RAINFALL AT ISOLATED PLACES LIKELY OVER COASTAL ANDHRA PRADESH AND LIGHT MODERATE RAINFALL AT A FEW PLACES IS LIKELY O SOUTH ODISHA.	S IS TO
	12 <sup>th</sup> MAY: LIGHT TO MODERATE RAINFALL LIKELY AT MAPLACES OVER COASTAL ANDHRA PRADESH, COAS AREAS OF ODISHA AND WEST BENGAL AND HE RAINFALL AT ISOLATED PLACES OVER COASTAL AND PRADESH.	STAL AVY

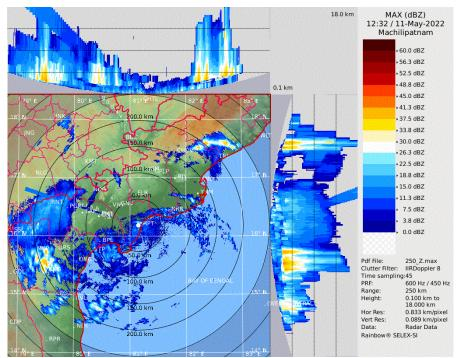
SAT : INSAT-3D IMG IMG\_TIR1\_TEMP 10.8 um

11-05-2022/(1200 to 1226) GMT 11-05-2022/(1730 to 1756) IST



L1C Mercator

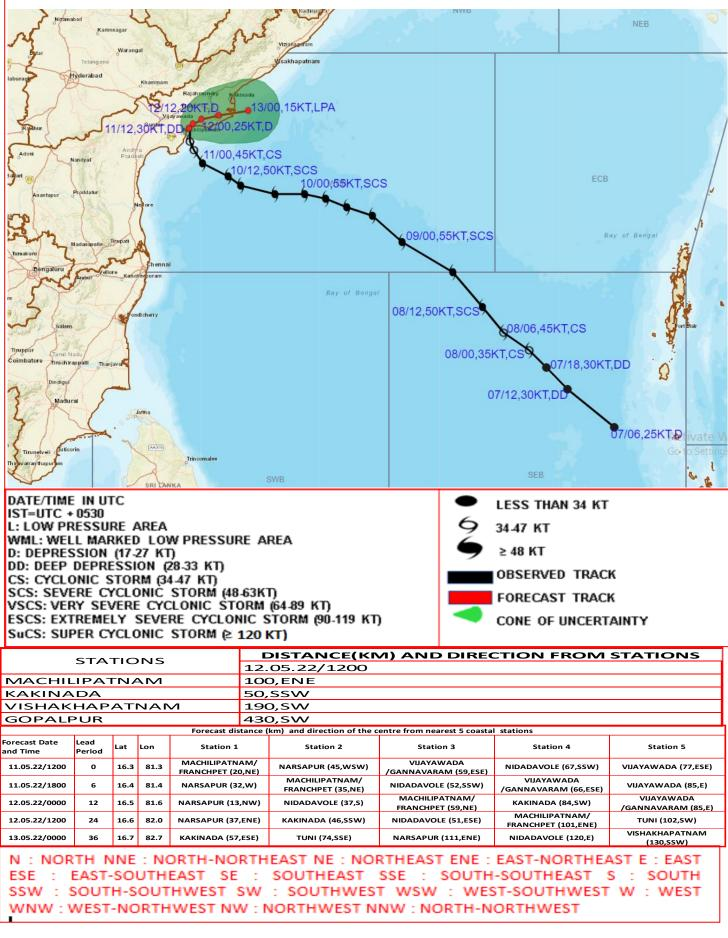




Reflectivity imagery from Doppler weather RADAR Vishakhapatnam based on 1802 hrs IST of 11<sup>th</sup> May 2022.

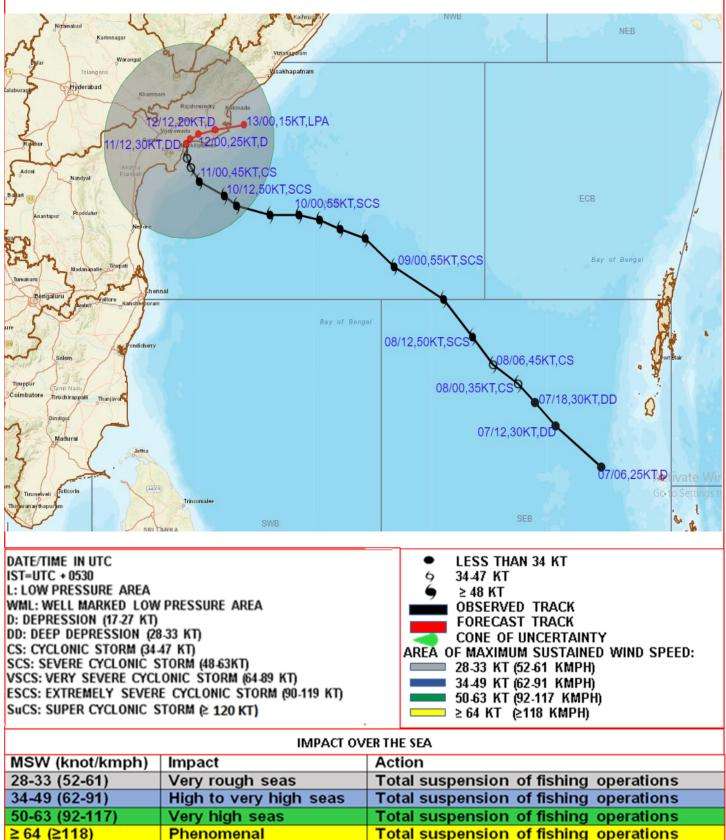


FORECAST TRACK AND INTENSITY OF DEEP DEPRESSION (REMNANT OF CYCLONIC STORM 'ASANI') ALONGWITH CONE OF UNCERTAINTY OVER WESTCENTRAL BAY OF BENGAL CLOSED TO ANDHRA PRADESH COAST BASED ON 1200 UTC OF 11<sup>TH</sup> MAY 2022





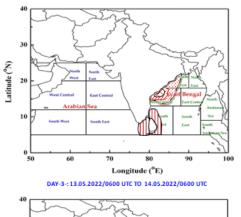
FORECAST TRACK AND INTENSITY ALONGWITH QUADRANT WIND DISTRIBUTION OF DEEP DEPRESSION (REMNANT OF CYCLONIC STORM 'ASANI') OVER WESTCENTRAL BAY OF BENGAL CLOSED TO ANDHRA PRADESH COAST BASED ON 1200 UTC OF 11<sup>TH</sup> MAY 2022

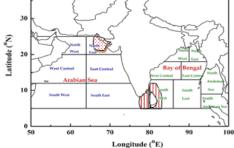


## **FISHERMEN WARNING GRAPHICS**

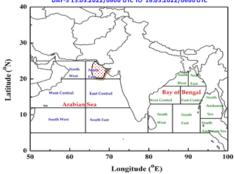
## INDIA METEOROLOGICAL DEPARTMENT FISHERMAN WARNING FOR BAY OF BENGAL AND ARABIAN SEA

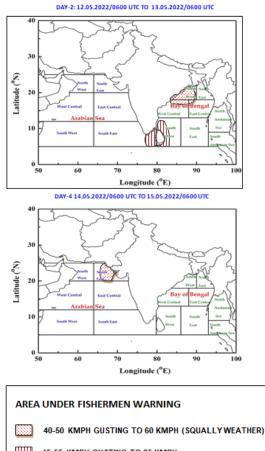
DAY-1: 11.05.2022/0600 UTC TO 12.05.2022/0600 UTC

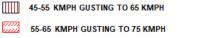




DAY-5 15.05.2022/0600 UTC TO 16.05.2022/0600 UTC







- 65-75 KMPH GUSTING TO 85 KMPH
- 70-80 KMPH GUSTING TO 90 KMPH
- 75-85 KMPH GUSTING TO 95 KMPH
- 90-100 KMPH GUSTING TO 110 KMPH